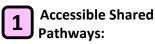
Lake Albert Precinct – Future Use and Development Map

The Lake Albert Precinct is a popular destination. This map identifies infrastructure additions and permitted activities to enhance the precinct as a key destination capitalising on the Active Travel Routes and the Wiradjuri Trail. (indicative positioning only)



- Widen to 3 metres and seal
- Spaced seating and water refill stations
- Develop connections from carparking lay-by locations.



- Restoration of eroded areas
- Ongoing removal of encroaching vegetation due to low water levels
- Provision of Accessible Pier and Fishing Platforms.

Key Entertainment 3 Nodes (Ron Wheeler/Bosley/Apex and Ray **Beddoe Parks:**

- Hard stands
- Formal access and car parking
- Increased seating/tables/shelters
- Event power supply and increased lighting
- Three-bin waste management system
- Temporary/Event food licensing.

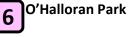


- **Permit Commercial** Operations e.g. Containerised Hospitality/Aquatic **Recreation Hire**
- Explore options for future use of kiosk building
- Redevelop Public Hall/Public Amenities to incorporate Change Rooms, Adult Laydown Change Facility
- Construct Bike Facility, Stage Area, Basketball Court



Event Viewing Area:

- Event power supply and increased lighting
- Formal access.



- **Renew Dog Agility Park**
- Increase seating
- **Provision of Public Toilets**

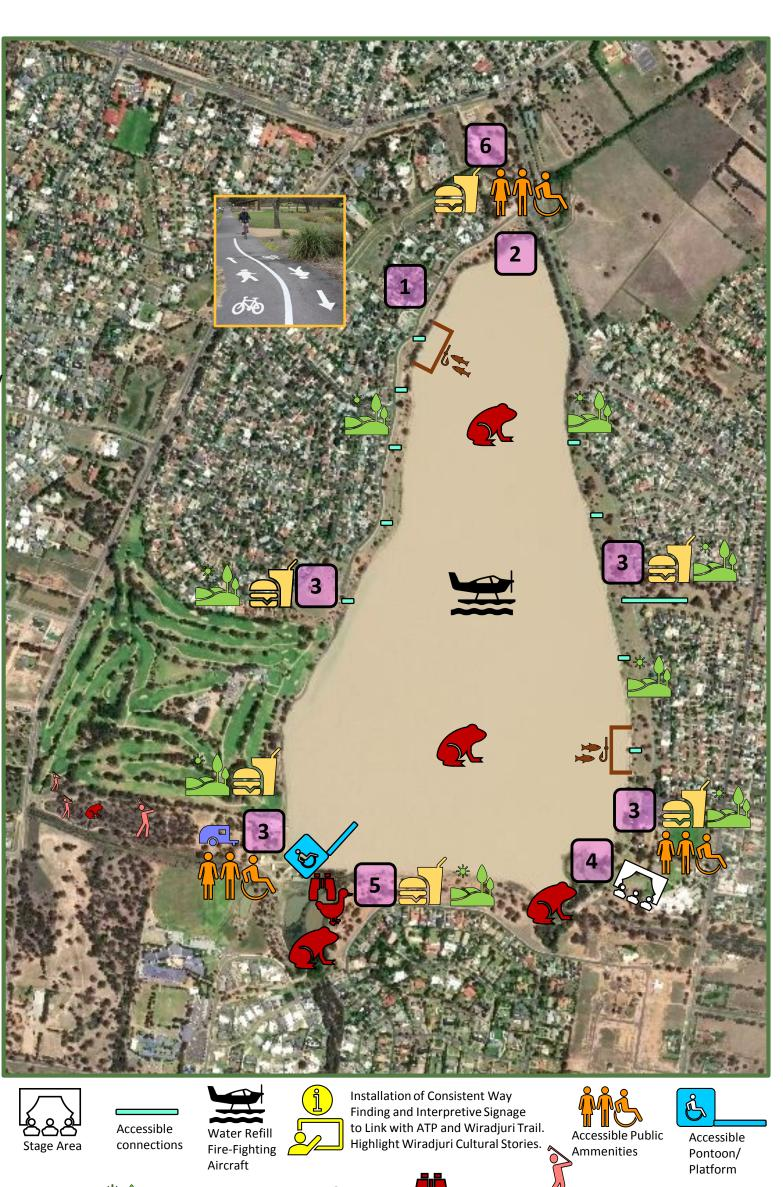
Accessible

Food Licensing

ishing

Platform

Irrigation of green spaces.



🚺 Tree Plantings for Shade Temporary and Event and Irrigated Green Spaces



Bird Hide

Golf Člub Expansion

Primitive Camping/ Ecotourism Accommodation